

1300 15<sup>th</sup> Ave N | Moorhead, MN 56560 | 218.299.5340

# Adopt a Park: Allyson



**Zone Details** 

The park runs from 3rd St S to the back end of the soccer field.

**Recommended Parking:** Parking is available along 3rd St S.

Adopted by:

Acres: 4

Garbage: Tied and placed inside the garbage cans in the park. Please notify Moorhead Parks and Recreation of location when complete with the clean up to have garbage bags picked up:



1300 15<sup>th</sup> Ave N | Moorhead, MN 56560 | 218.299.5340

### Adopt a Park: Alm



**Zone Details** 

the tennis courts on the east side. 14th Ave serves as the southern border.

Recommended Parking: Parking is available along Elm St S.

Adopted by:

Acres: 2.5

Garbage: Tied and placed inside the garbage cans in the park. Please notify Moorhead Parks and Recreation of location when complete with the clean up to have garbage bags picked up:



## Adopt a Park: Angelas



corner, with trees bordering its northern and southern boundaries.

**Recommended Parking:** Parking is available along 2nd St S.

Adopted by:

Acres: 2

**Garbage:** Tied and placed inside the garbage cans in the park. Please notify Moorhead Parks and Recreation of location when complete with the clean up to have garbage bags picked up:



1300 15<sup>th</sup> Ave N | Moorhead, MN 56560 | 218.299.5340

## Adopt a Park: Arbor



## **Zone Details**

Park runs from 30th St N to each end of the pond in the southern corner.

**Recommended Parking:** Parking is available along 30th St N.

Adopted by:

Acres: 2

**Garbage:** Tied and placed inside the garbage cans in the park. Please notify Moorhead Parks and Recreation of location when complete with the clean up to have garbage bags picked up:



1300 15<sup>th</sup> Ave N | Moorhead, MN 56560 | 218.299.5340

### Adopt a Park: Arrowhead



**Zone Details** 

The park is bordered by fencing on its eastern and northern boundaries with 6th Ave N on its southern end.

**Recommended Parking:** Parking is available along 6th Ave N.

Adopted by:

Acres: .5

**Garbage:** Tied and placed inside the garbage cans in the park. Please notify Moorhead Parks and Recreation of location when complete with the clean up to have garbage bags picked up:



1300 15<sup>th</sup> Ave N | Moorhead, MN 56560 | 218.299.5340

# Adopt a Park: Belsly



Recommended Parking: Parking is available along 12th St S.

Adopted by:

**Zone Details** 

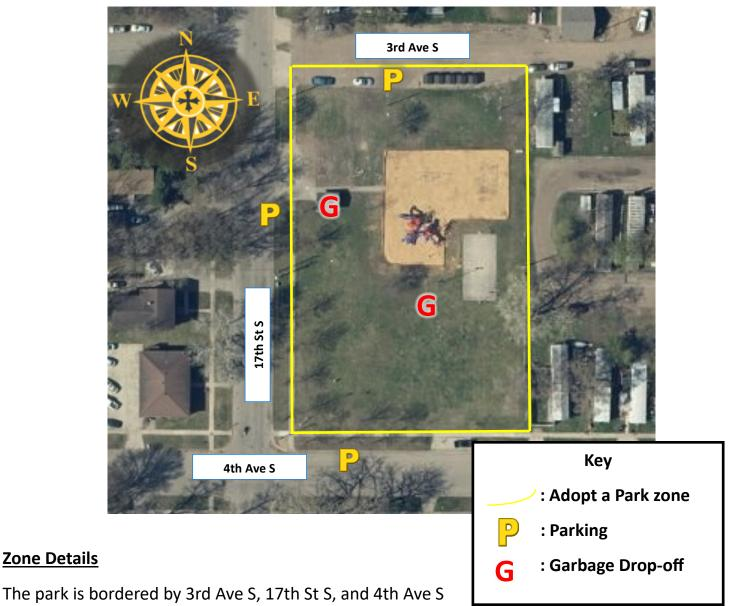
Acres: .5

Garbage: Tied and placed inside the garbage cans in the park. Please notify Moorhead Parks and Recreation of location when complete with the clean up to have garbage bags picked up:



1300 15<sup>th</sup> Ave N | Moorhead, MN 56560 | 218.299.5340

# Adopt a Park: Bennett



**Zone Details** 

with trees and fencing on its eastern end.

**Recommended Parking:** Parking is available along each of the streets around the park.

Adopted by:

Acres: 2

Garbage: Tied and placed inside the garbage cans in the park. Please notify Moorhead Parks and Recreation of location when complete with the clean up to have garbage bags picked up:



# Adopt a Park: Brentwood Acres



into the park from 62nd Ave N.

Recommended Parking: Parking is available along 62nd Ave N.

Adopted by:

Acres: 4.5

Garbage: Tied and placed inside the garbage cans in the park. Please notify Moorhead Parks and Recreation of location when complete with the clean up to have garbage bags picked up:



1300 15<sup>th</sup> Ave N | Moorhead, MN 56560 | 218.299.5340

## Adopt a Park: Bridgeview/Original Homestead



trees next to the parking loop.

**Recommended Parking:** Parking is available in the 7th St N parking loop.

Adopted by: Acres: 13.5

**Garbage:** Tied and placed inside the garbage cans in the park. Please notify Moorhead Parks and Recreation of location when complete with the clean up to have garbage bags picked up:



1300 15<sup>th</sup> Ave N | Moorhead, MN 56560 | 218.299.5340

## Adopt a Park: Buland



**Zone Details** 

The park is bordered by 18th St N, 13th Ave N, and 18 1/2 St N with trees on its southern border.

**Recommended Parking:** Parking is available along each of the streets around the park.

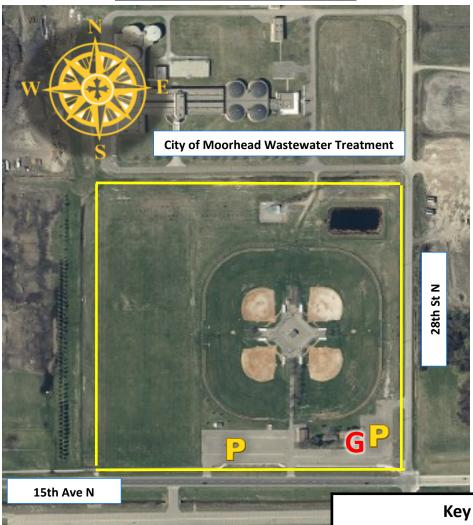
Adopted by:

Acres: 1.5



1300 15<sup>th</sup> Ave N | Moorhead, MN 56560 | 218.299.5340

## Adopt a Park: Centennial



### **Zone Details**

The park is bordered by 15th Ave N and 28th St N with the City of Moorhead Wastewater Treatment Facility on its northern end.

**Recommended Parking:** Parking is available in the parking lots at the southern end of the ball diamonds.

: Adopt a Park zone

: Garbage Drop-off

: Parking

Adopted by:

Acres: 34



1300 15<sup>th</sup> Ave N | Moorhead, MN 56560 | 218.299.5340

## Adopt a Park: Crystal Creek



### **Zone Details**

The park is bordered by Oakport St N and 51st Ave N with trees on its northernmost end.

**Recommended Parking:** Parking is available along Oakport St N.

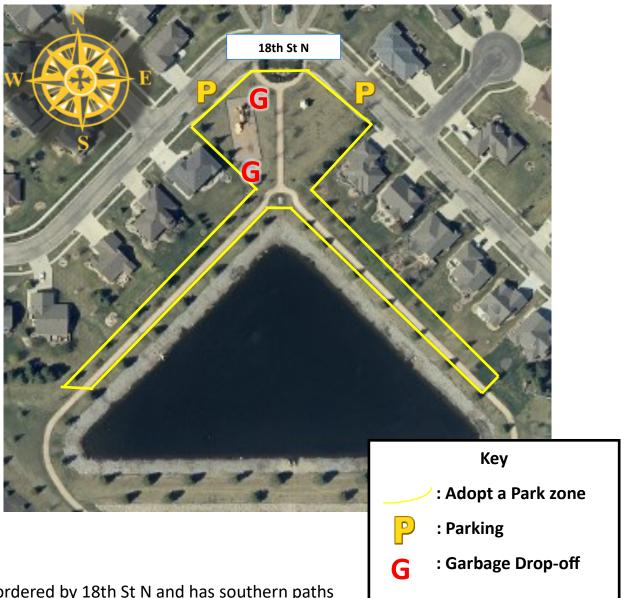
Adopted by:

Acres: 1



1300 15<sup>th</sup> Ave N | Moorhead, MN 56560 | 218.299.5340

### Adopt a Park: Evergreen Meadows



### **Zone Details**

The park is bordered by 18th St N and has southern paths that have trees on either side.

**Recommended Parking:** Parking is available along 18th St N.

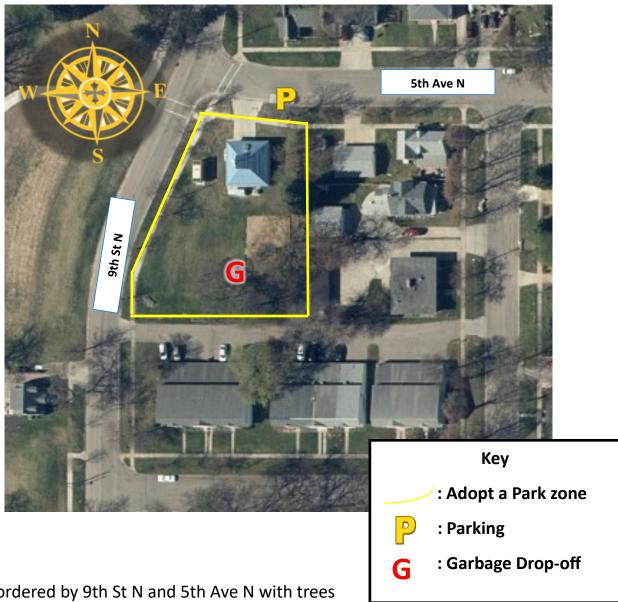
Adopted by:

Acres: 1.5



1300 15<sup>th</sup> Ave N | Moorhead, MN 56560 | 218.299.5340

# Adopt a Park: Five Nine



### **Zone Details**

The park is bordered by 9th St N and 5th Ave N with trees on its eastern end.

**Recommended Parking:** Parking is available along 5th Ave N.

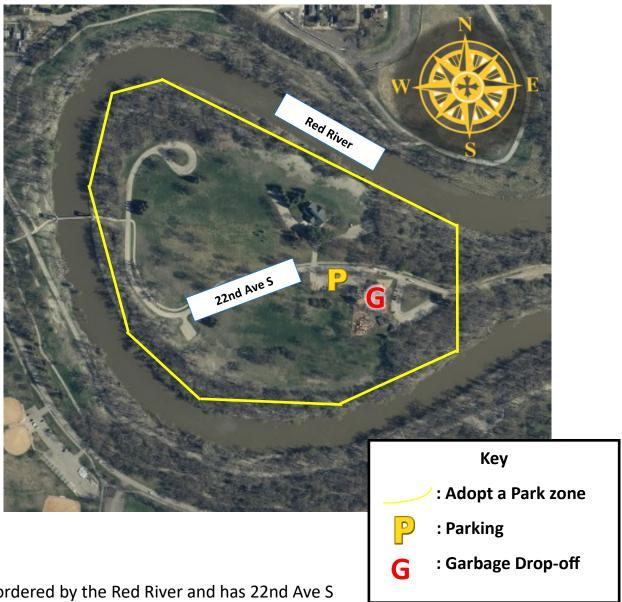
Adopted by:

Acres: .5



1300 15<sup>th</sup> Ave N | Moorhead, MN 56560 | 218.299.5340

## Adopt a Park: Gooseberry Mound



### **Zone Details**

The park is bordered by the Red River and has 22nd Ave S run throughout the site.

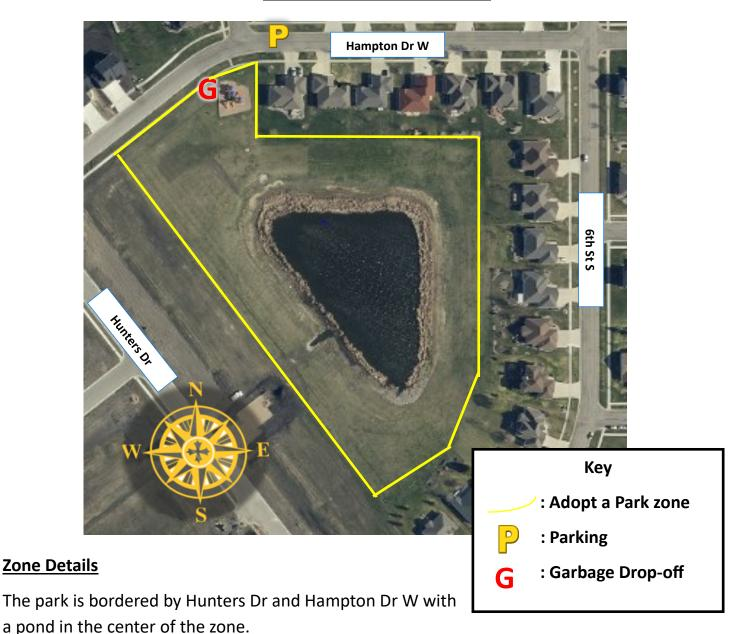
Recommended Parking: Parking is available in the parking lot along 22nd Ave S by the playground.

Adopted by:

Acres: 42



### Adopt a Park: Hampton



Recommended Parking: Parking is available along Hampton Dr W.

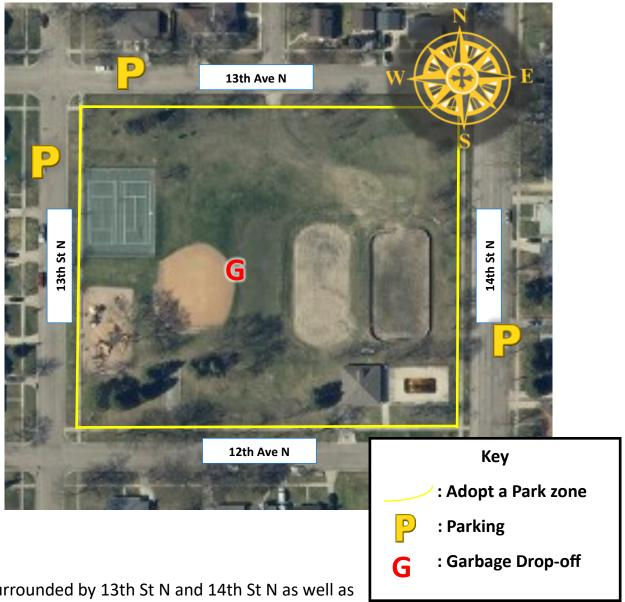
Adopted by:

Acres: 7.5



1300 15<sup>th</sup> Ave N | Moorhead, MN 56560 | 218.299.5340

### Adopt a Park: Hansmann



**Zone Details** 

The park is surrounded by 13th St N and 14th St N as well as 13th Ave N and 12th Ave N.

**Recommended Parking:** Parking is available all around the park.

Adopted by:

Acres: 4.5



1300 15<sup>th</sup> Ave N | Moorhead, MN 56560 | 218.299.5340



: Garbage Drop-off

### **Zone Details**

The park is bordered by 24th Ave S and walkways that run along the pond.

**Recommended Parking:** Parking is available at the north end of the zone in the parking lot.

Adopted by:

Acres: 4



1300 15<sup>th</sup> Ave N | Moorhead, MN 56560 | 218.299.5340

## Adopt a Park: Horn



**Zone Details** 

loop at the end of Rivershore Dr S.

**Recommended Parking:** Parking is available in the loop at the end of Rivershore Dr S.

Adopted by:

Acres: 8.5



1300 15<sup>th</sup> Ave N | Moorhead, MN 56560 | 218.299.5340

### Adopt a Park: Johnson Farms



The park is surrounded by Johnson Dr, 14th St S, 16th St S, and 40th Ave S, with housing and trees as the zone boundaries.

**Recommended Parking:** Parking is available all around the park.

Adopted by:

Acres: 7



1300 15<sup>th</sup> Ave N | Moorhead, MN 56560 | 218.299.5340

## Adopt a Park: Knapp



### **Zone Details**

The park is bordered by 5th St S and 6th St S with trees and fencing on the northern and southern ends.

**Recommended Parking:** Parking is available along 6th St S.

Adopted by:

Acres: .5



1300 15<sup>th</sup> Ave N | Moorhead, MN 56560 | 218.299.5340

## Adopt a Park: Lamb



### **Zone Details**

The park is bordered by 12th Ave S, 14th Ave S, 13th St S, and 14th St S.

**Recommended Parking:** Parking is available along 13th St S and 14th Ave S.

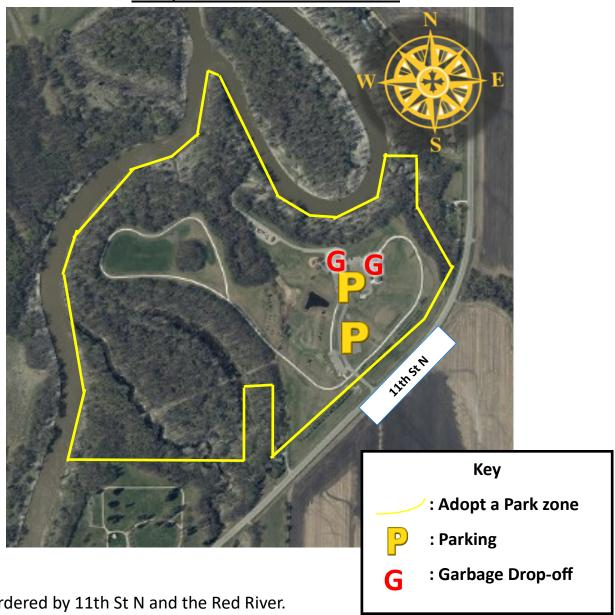
Adopted by:

Acres: 4



1300 15<sup>th</sup> Ave N | Moorhead, MN 56560 | 218.299.5340

### Adopt a Park: M.B. Johnson



**Zone Details** 

The park is bordered by 11th St N and the Red River.

**Recommended Parking:** Parking is available in the parking lots upon entering the park.

Adopted by: Acres: 110



Adopt a Park: W.H. Davy



### **Zone Details**

The park is bordered by 1st Ave N and 8th St N with the Red River running along its western edge.

**Recommended Parking:** Parking is available in the parking lots by the playground.

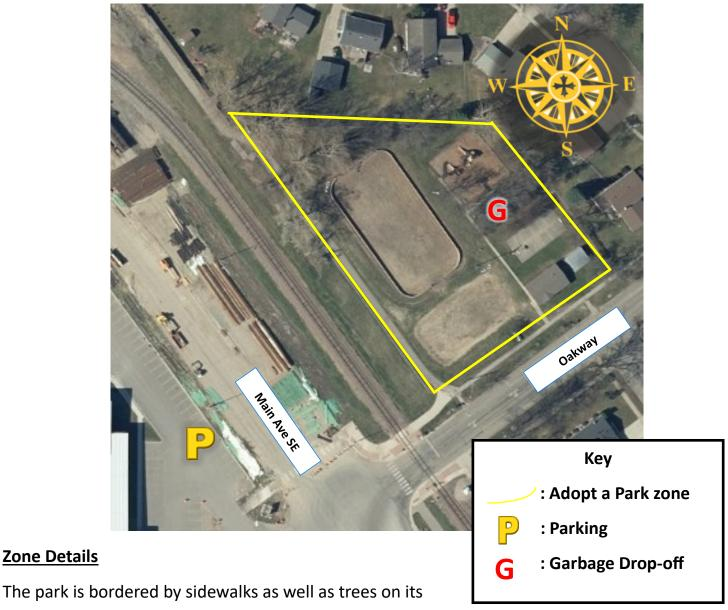
Adopted by:

Acres: 8.5



1300 15<sup>th</sup> Ave N | Moorhead, MN 56560 | 218.299.5340

# Adopt a Park: Morningside



**Zone Details** 

northern end.

Recommended Parking: Parking is available in the Cullen Hockey Center parking lot.

Adopted by:

Acres: 1.5



1300 15<sup>th</sup> Ave N | Moorhead, MN 56560 | 218.299.5340

### Adopt a Park: Northeast



### **Zone Details**

The park is bordered on all ends by 7th and 8th Ave N, as well as 18th and 19th St N.

Recommended Parking: Parking is available on 8th Ave N as well as 18th St N.

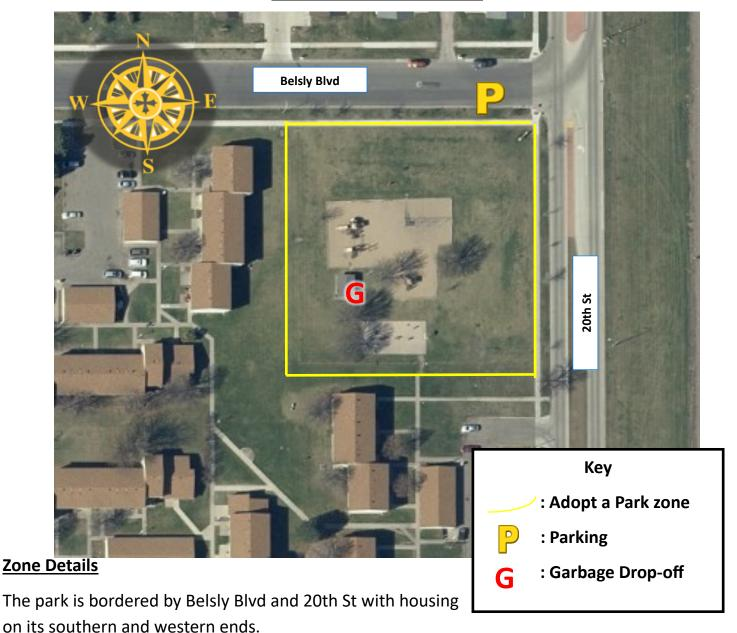
Adopted by:

Acres: 2



1300 15<sup>th</sup> Ave N | Moorhead, MN 56560 | 218.299.5340

# Adopt a Park: Queens



Recommended Parking: Parking is available on Belsly Blvd.

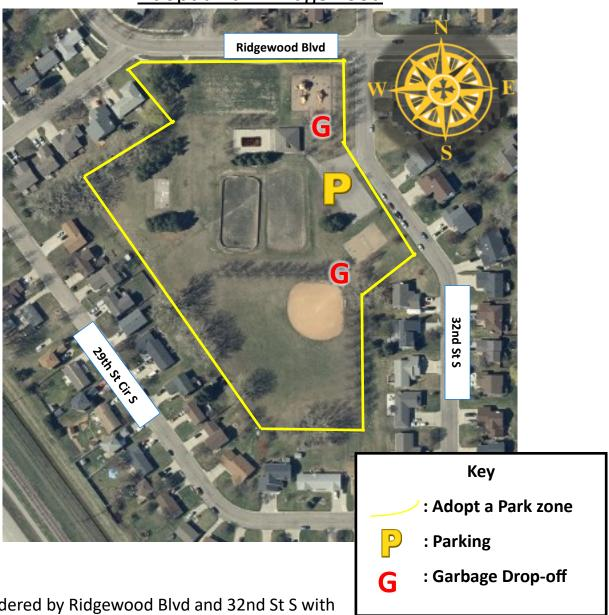
Adopted by:

Acres: 1



1300 15<sup>th</sup> Ave N | Moorhead, MN 56560 | 218.299.5340

### Adopt a Park: Ridgewood



**Zone Details** 

The park is bordered by Ridgewood Blvd and 32nd St S with fencing and trees also serving as a border on the southern end.

**Recommended Parking:** Parking is available in the parking lot off of 32nd St S.

Adopted by:

Acres: 6.5



## Adopt a Park: River Oaks



**Recommended Parking:** Parking is available at the end of 20th St.

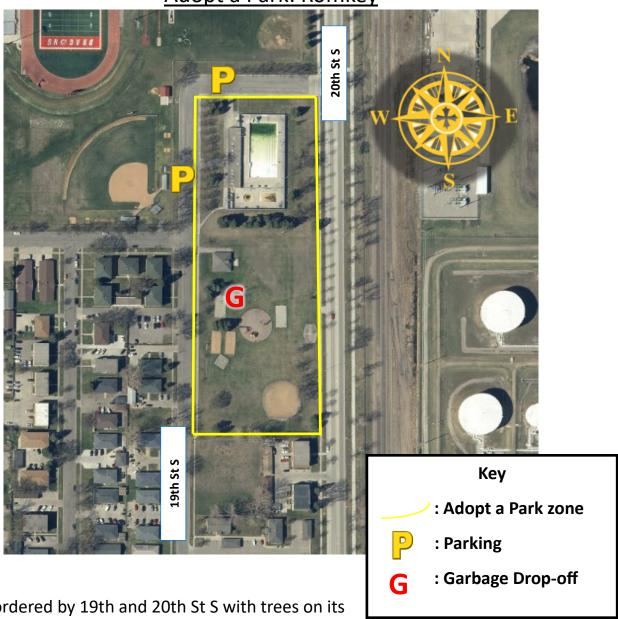
Adopted by:

Acres: 1



1300 15<sup>th</sup> Ave N | Moorhead, MN 56560 | 218.299.5340

Adopt a Park: Romkey



### **Zone Details**

The park is bordered by 19th and 20th St S with trees on its southern end.

Recommended Parking: Parking is available in parking lot along 19th St S.

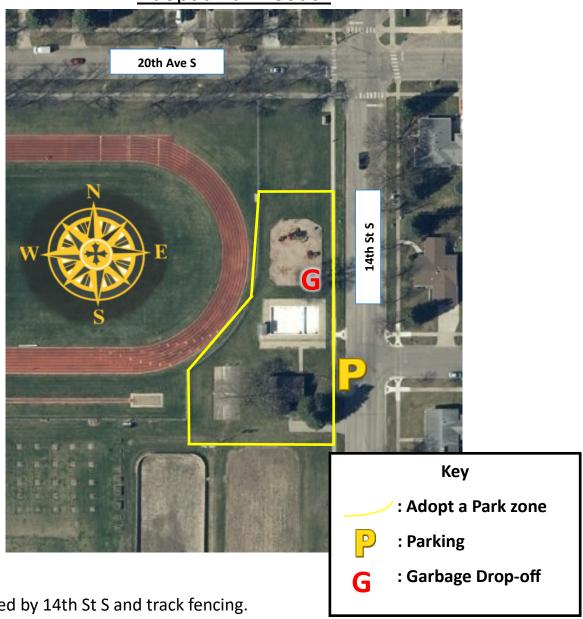
Adopted by:

Acres: 7



1300 15<sup>th</sup> Ave N | Moorhead, MN 56560 | 218.299.5340

## Adopt a Park: South



### **Zone Details**

The park is bordered by 14th St S and track fencing.

**Recommended Parking:** Parking is available on 14th St S.

Adopted by:

Acres: 1



1300 15<sup>th</sup> Ave N | Moorhead, MN 56560 | 218.299.5340

## Adopt a Park: Southside Regional



**Zone Details** 

Ave S.

Recommended Parking: Parking is available in parking lot off of 23rd St S.

Adopted by: Acres: 100



1300 15<sup>th</sup> Ave N | Moorhead, MN 56560 | 218.299.5340

Adopt a Park: Stonemill



**Zone Details** 

also serving as boundaries.

Recommended Parking: Parking is available on 45th Ave S.

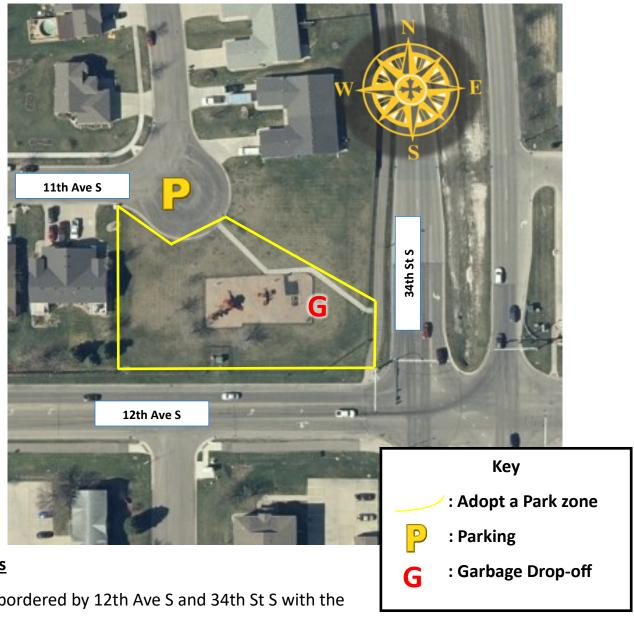
Adopted by:

Acres: 1.5



1300 15<sup>th</sup> Ave N | Moorhead, MN 56560 | 218.299.5340

## Adopt a Park: The Meadows



**Zone Details** 

The park is bordered by 12th Ave S and 34th St S with the 11th Ave S parking loop on its northern end.

**Recommended Parking:** Parking is available in the 11th Ave S parking loop.

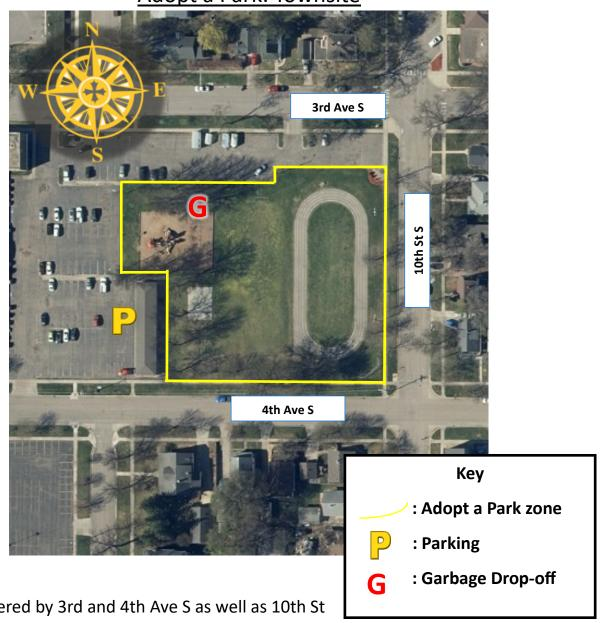
Adopted by:

Acres: 1



1300 15<sup>th</sup> Ave N | Moorhead, MN 56560 | 218.299.5340

## Adopt a Park: Townsite



**Zone Details** 

The park is bordered by 3rd and 4th Ave S as well as 10th St S.

**Recommended Parking:** Parking is available in the parking lot on the parks western end.

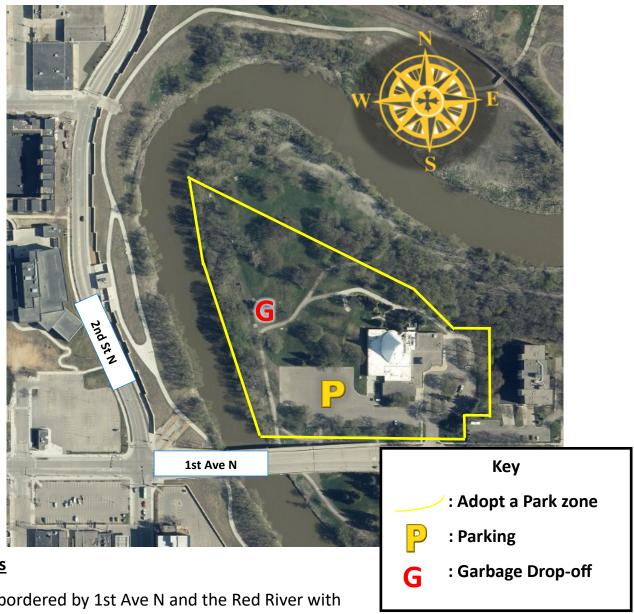
Adopted by:

Acres: 1.5



1300 15<sup>th</sup> Ave N | Moorhead, MN 56560 | 218.299.5340

## Adopt a Park: Viking Ship



### **Zone Details**

The park is bordered by 1st Ave N and the Red River with the Hjemkomst Center on the eastern end.

**Recommended Parking:** Parking is available in the Hjemkomst Center parking lot.

Adopted by:

Acres: 11



1300 15<sup>th</sup> Ave N | Moorhead, MN 56560 | 218.299.5340

Adopt a Park: Village Green East



**Zone Details** 

other sides.

Recommended Parking: Parking is available on Village Green Dr.

Adopted by:

Acres: 2



Adopt a Park: Village Green



### **Zone Details**

The park is bordered by 30th Ave S and 33rd Ave S with housing on its western end.

**Recommended Parking:** Parking is available in the parking lot off of 30th Ave S.

Adopted by:

Acres: 7



1300 15<sup>th</sup> Ave N | Moorhead, MN 56560 | 218.299.5340

Adopt a Park: Village Green Sixth



### **Zone Details**

The park is bordered by housing on its western end with sidewalks outlining the northeastern end.

**Recommended Parking:** Parking is available on 38th Ave S.

Adopted by:

Acres: 14



1300 15<sup>th</sup> Ave N | Moorhead, MN 56560 | 218.299.5340

## Adopt a Park: Voll



The park is bordered by Fairway Dr and Country Club Pkwy with housing and trees on the northern and southern ends.

Recommended Parking: Parking is available on Fairway Dr and Country Club Pkwy.

Adopted by:

Acres: 1.5



1300 15<sup>th</sup> Ave N | Moorhead, MN 56560 | 218.299.5340

## Adopt a Park: Woodlawn



### **Zone Details**

border of the park.

Recommended Parking: Parking is available in the parking lot off of 5th Ave S.

Adopted by:

Acres: 24