

Figure 5-1
Existing Transportation System
East Growth Area



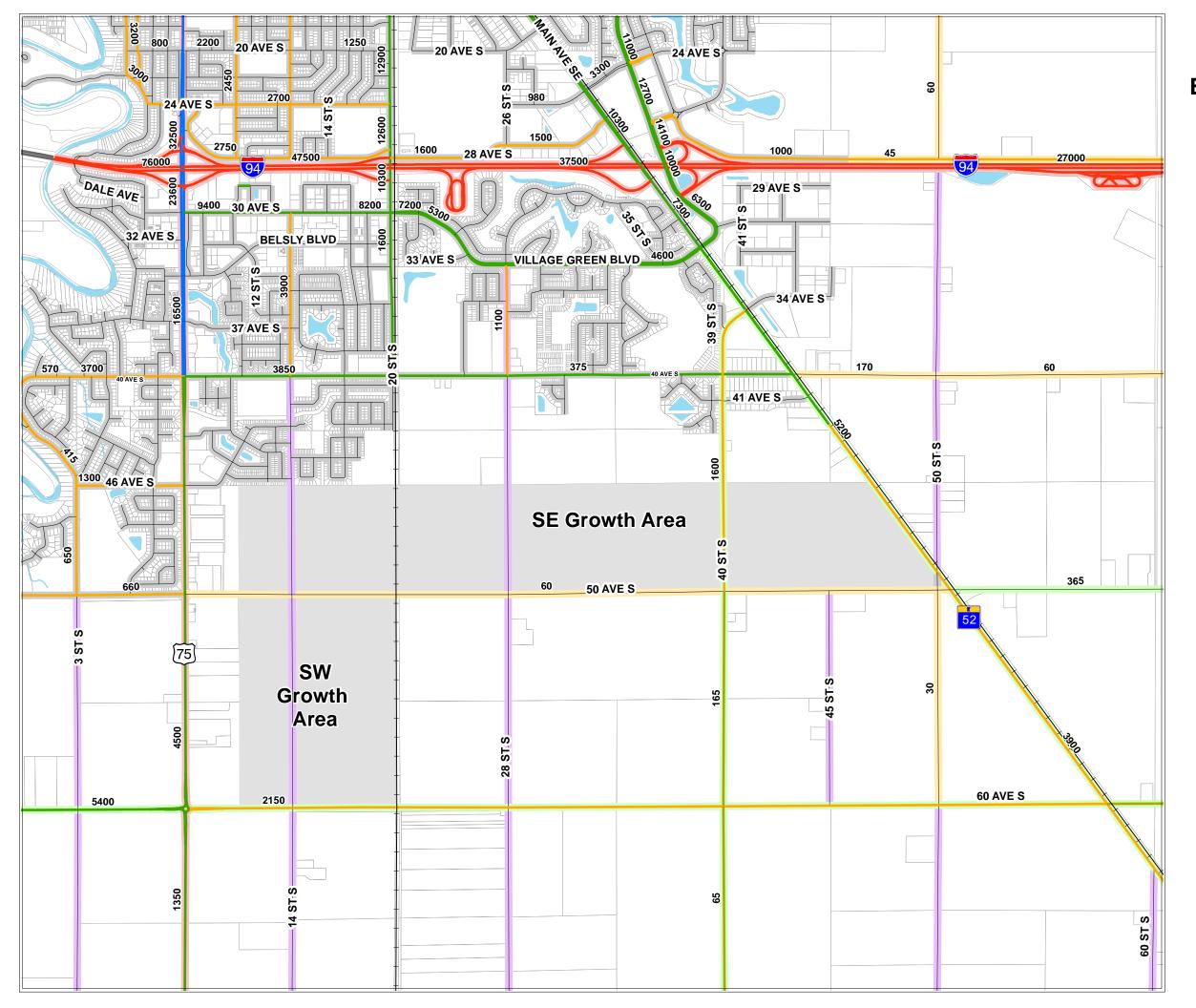
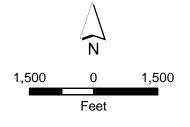



Figure 5-2

Existing Transportation System Southeast and Southwest Growth Areas



Functional Class:





Open Water

March 18, 2016



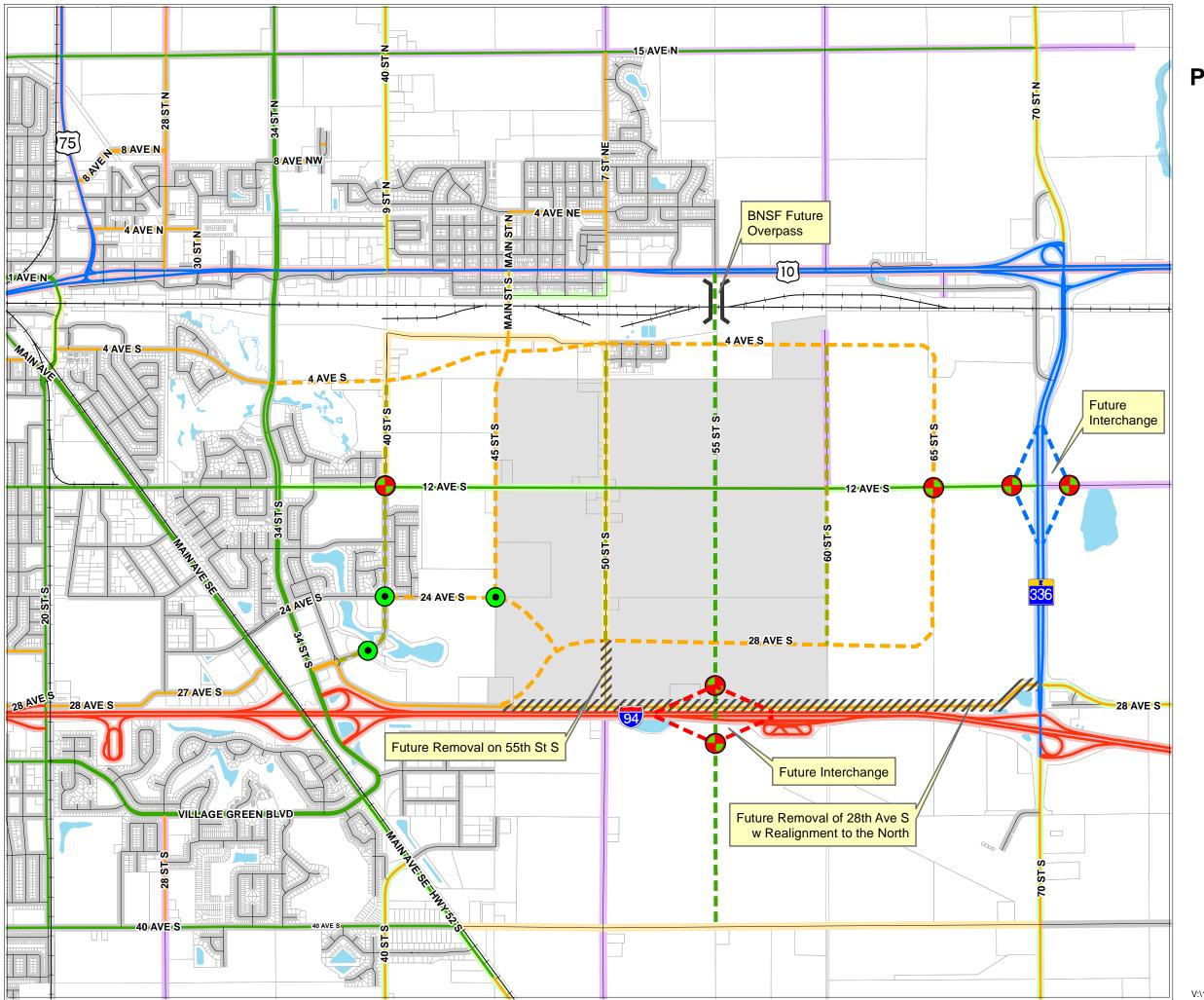


Figure 5-3

Proposed Transportation System East Growth Area



March 10, 2016

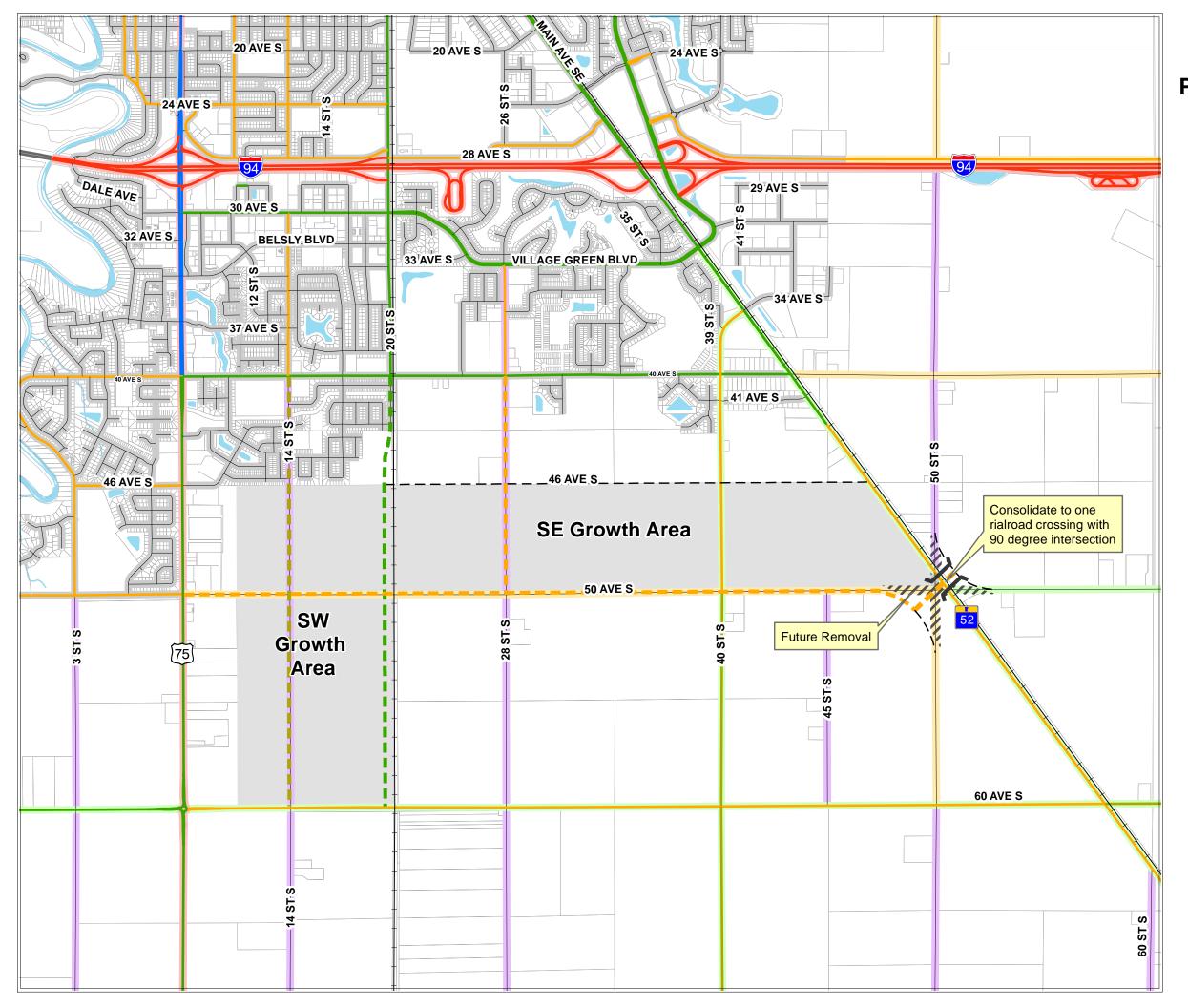
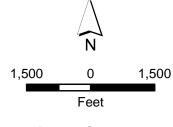


Figure 5-4

Proposed Transportation System Southeast and Southwest Growth Areas



Functional Class:

Interstate
Pricipal Arterial
Minor Arterial

Future Minor Arterial
Collector

Future CollectorLocal Collector

--- Future Local Collector

—— Local

-- - Future Local

Ownership:

Federal Highway

State Highway

County State Aid HighwayCounty Highway

Local Road

Township Road

--- Railroad Tracks

SE and SW Growth Areas

Open Water

October 10, 2016



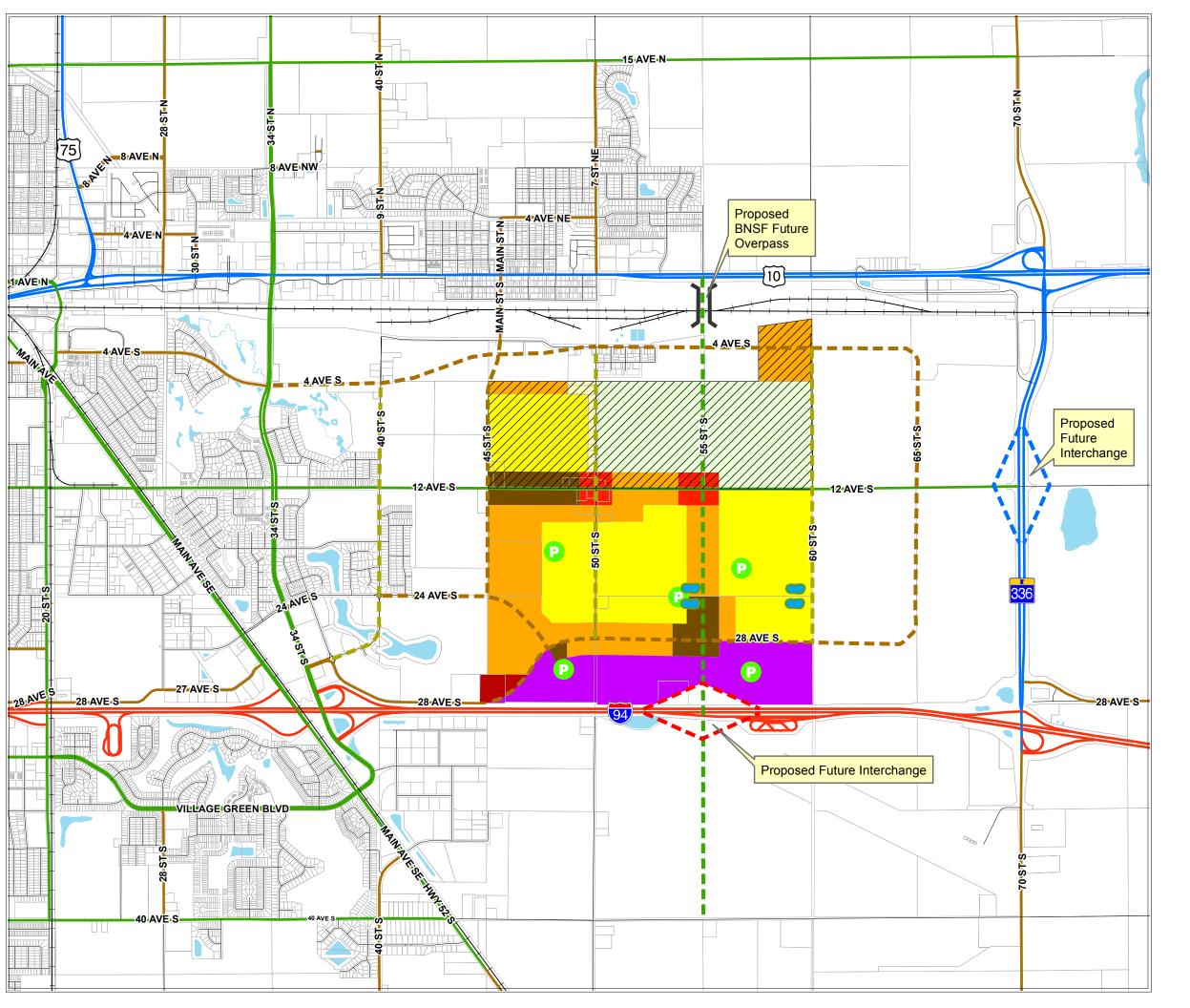
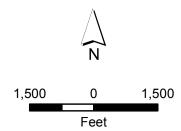


Figure 7-1

Proposed Future Land Use and Transportation System East Growth Area



Functional Class:

Interstate

Pricipal Arterial

— Minor Arterial

■ ■ Future Minor Arterial

Collector

- - Future Collector

Local Collector

- Future Local Collector

—— Local

Future Land Use:

Agricultural

Rural Residential

Low Density Residential

Medium Density Residential

High Density Residential

9 ,

Community Commercial

Regional Commercial

Mixed Use

Stormwater Ponds (Preliminary Location)

Park (Preliminary Location)

Dilworth Future Land Use Area Shown for Informational Purposes Only

August, 2016



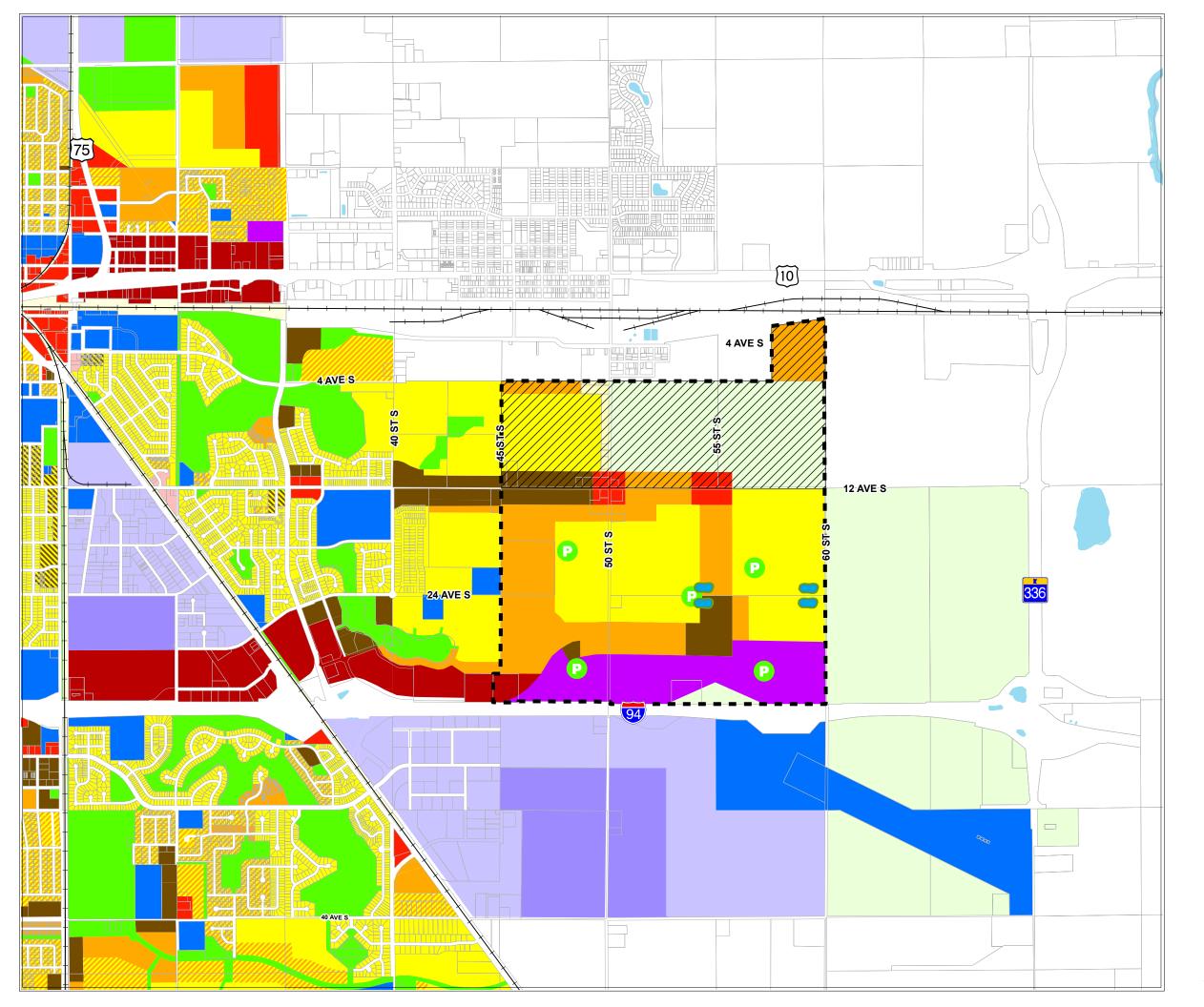
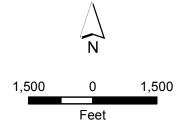


Figure 7-2

Proposed Future Land Use 2009 and 2016 **East Growth Area**



Future Land Use

Agricultural

Railroad

Rural Residential

Low Density Residential

Medium Density Residential

Medium Density Mixed Residential

High Density Residential

High Density Mixed Residential

Neighborhood Commercial

Community Commercial

Regional Commercial

Downtown

Mixed Use

Light Industrial

Heavy Industrial

Public/Institutional

Parks/Open Space

East Growth Area

Stormwater Ponds (Preliminary Location)

Park (Preliminary Location)

Dilworth Future Land Use Area Shown for Informational Purposes Only

August, 2016



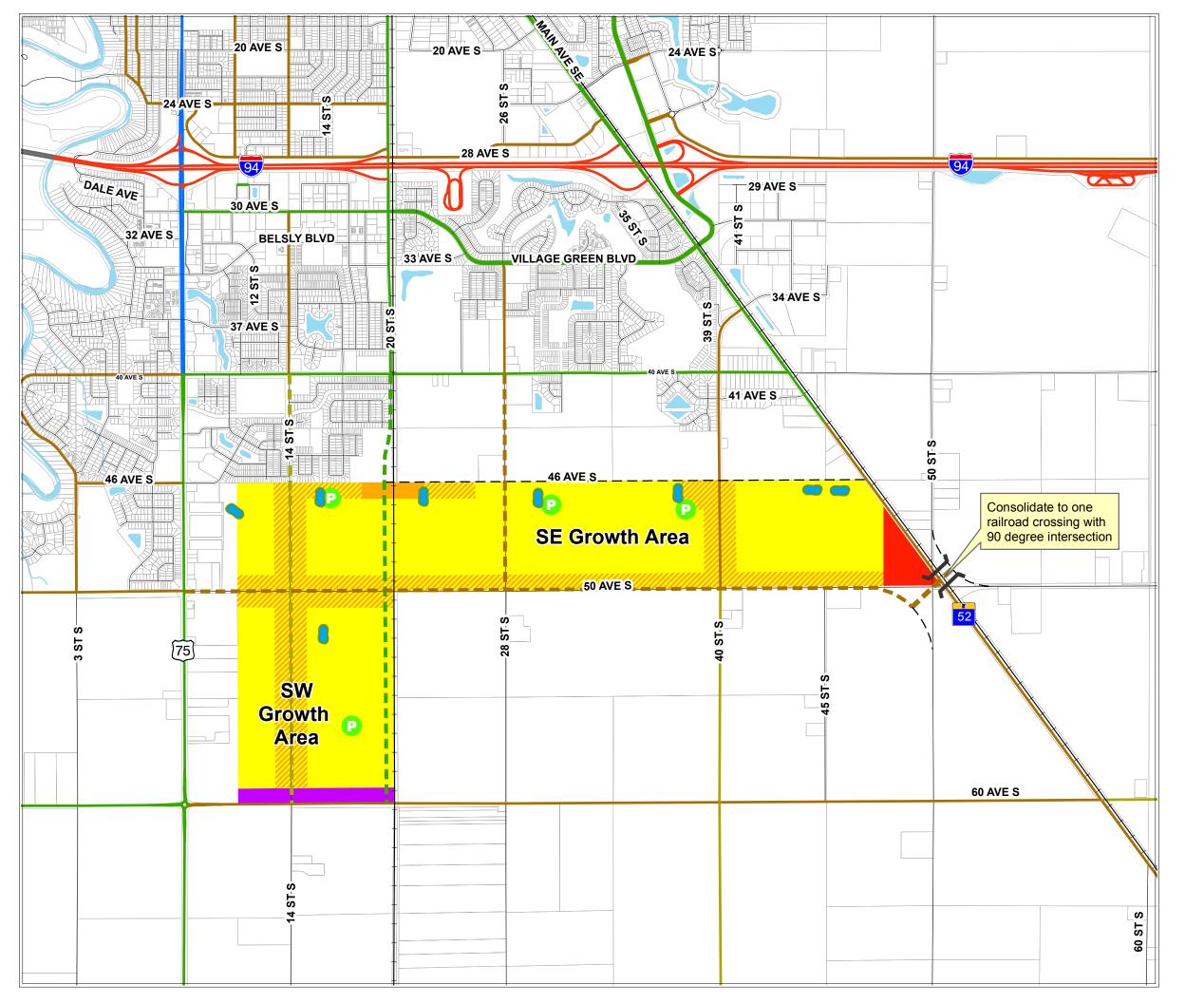
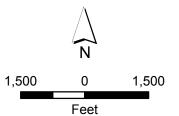


Figure 7-3

Proposed Future Land Use and Transportation System Southeast and Southwest Growth Areas



Functional Class:

Interstate

Pricipal Arterial

Minor Arterial

Future Minor Arterial

Collector

- - Future Collector

Local Collector

Future Local Collector

— Local

Future Land Use:

Low Density Residential

Medium Density Residential

Medium Density Mixed Use Residential

Community Commercial

Mixed Use

Stormwater Ponds (Preliminary Location)

Park (Preliminary Location)

October 10, 2016



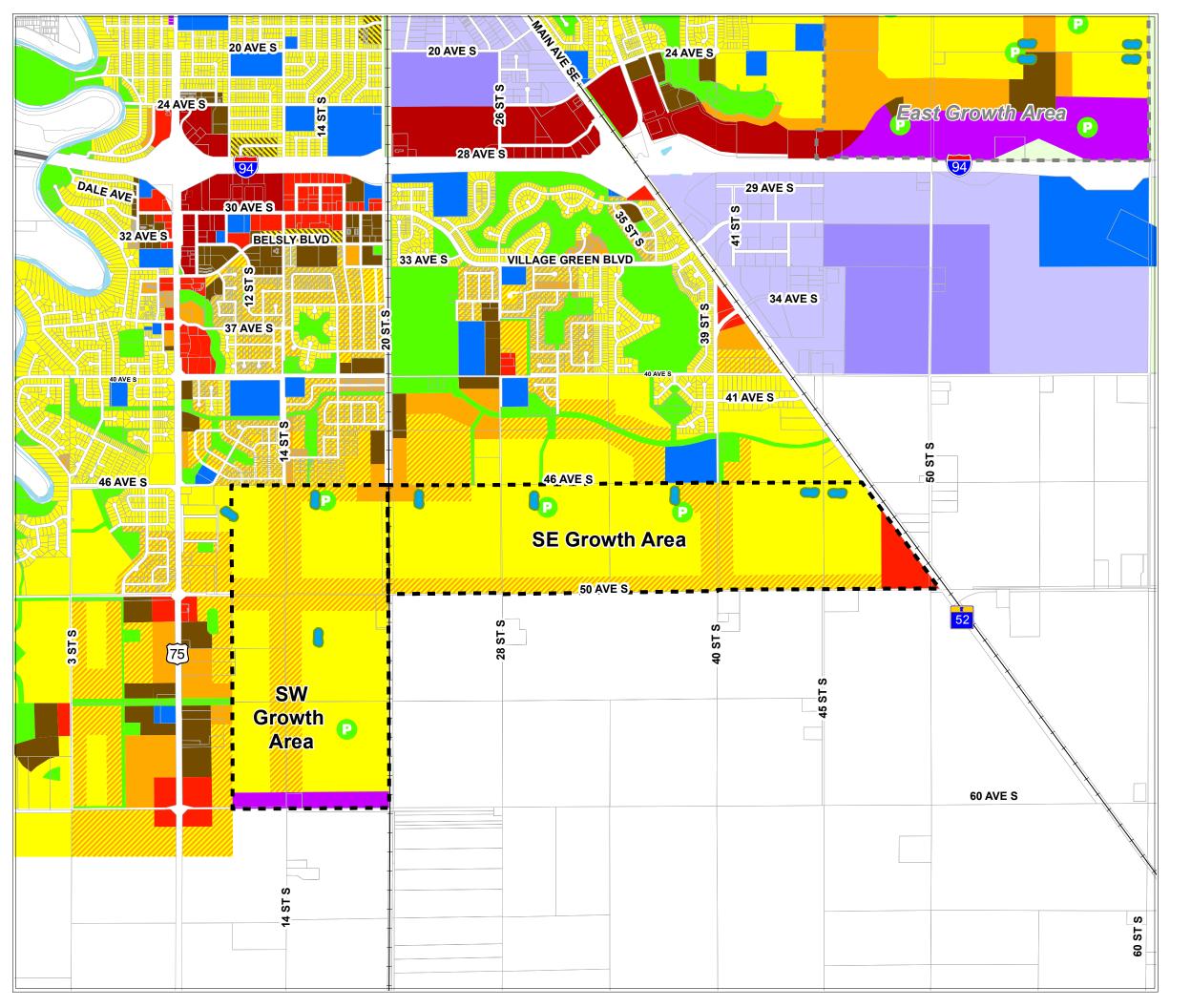
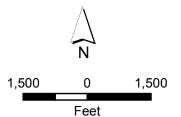


Figure 7-4

Proposed Future Land Use 2009 and 2016 Southeast and Southwest Growth Areas





August, 2016

